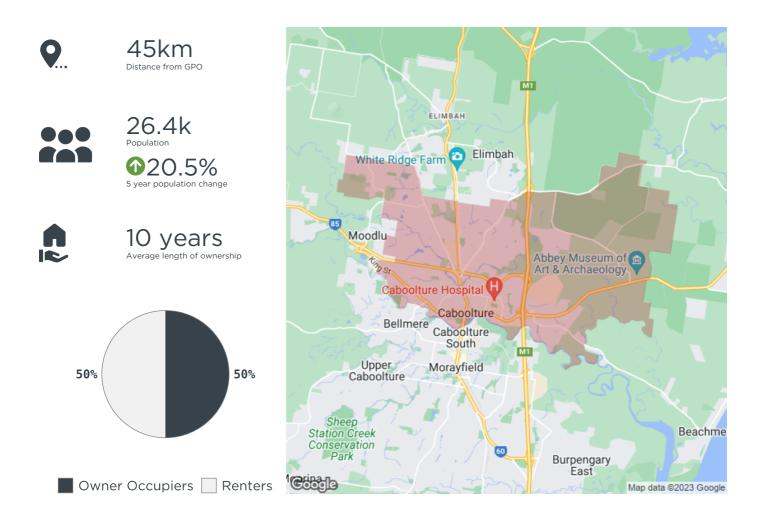
Suburb Profile Report Caboolture QLD 4510

Prepared on 26 April 2023









The size of Caboolture is approximately 68.7 square kilometres. It has 88 parks covering nearly 17.6% of total area. The population of Caboolture in 2011 was 21,929 people. By 2016 the population was 26,417 showing a population growth of 20.5% in the area during that time. The predominant age group in Caboolture is 20-29 years. Households in Caboolture are primarily couples with children and are likely to be repaying \$1400 - \$1799 per month on mortgage repayments. In general, people in Caboolture work in a labourer occupation. In 2011, 49.7% of the homes in Caboolture were owner-occupied compared with 48.6% in 2016. Currently the median sales price of houses in the area is \$570,000.

Total dwellings	Total new listings*	Median Value	Total number currently listed
9,115	578	\$566,258	95
1,981	64	\$291,224	7

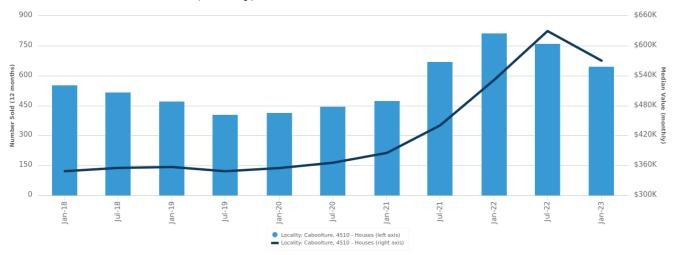
^{*}Total number of unique properties listed for sale over the past 12 months.





Houses: For Sale

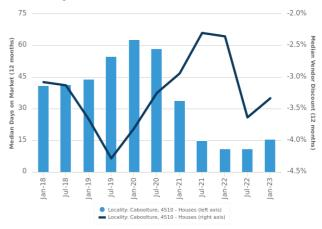
Number Sold vs. Median Value (monthly)



Change in Median Value

50.0% 40.0% 30.0% 20.0% 10.0% -10

Median Days on Market vs. Median Vendor Discount





\$\$\$

\$660,000

The 75th percentile sale price of sales over the past 12 months within the suburb.

\$\$ Median Price*

\$570,000

The middle sale price of all transactions recorded over the past 12 months within the suburb. Note that sale prices lower than \$10,000 and higher than \$80,000,000 are excluded from the analysis.

\$
Lower Quartile Price*

\$505,000

The 25th percentile sale price of sales over the past 12 months within the

^{*}Statistics are calculated over a rolling 12 month period





Houses: Market Activity Snapshot

On The Market







Recently Sold



2/4 Gardens Court Caboolture QLD 4510

Listed on 21 Apr 2023 \$735K Neg

12 Bertha Street

Listed on 19 Apr 2023



15 Lillee Crescent Caboolture QLD 4510

Sold on 14 Mar 2023 \$490,000*







3/28-30 McKean Street Caboolture QLD 4510

Sold on 13 Feb 2023 \$238,000



20







2/2 Jive Court Caboolture QLD 4510

Listed on 24 Apr 2023 430000





38 McKean Street Caboolture QLD 4510

Sold on 20 Apr 2023 Not Disclosed





33 Jensen Road Caboolture QLD 4510

Listed on 22 Apr 2023 \$485K



211 Alcock Road Caboolture QLD 4510

Sold on 17 Apr 2023 Not Disclosed











68-70 Ann Maree Drive Caboolture QLD 4510

Listed on 24 Apr 2023 \$1,200,000



26 Smiths Road Caboolture QLD 4510

Sold on 24 Apr 2023 \$510,000*





41 Parish Road Caboolture QLD 4510

Listed on 24 Apr 2023 \$629,000



1-3 McCorley Court Caboolture QLD 4510

Sold on 21 Apr 2023 Not Disclosed





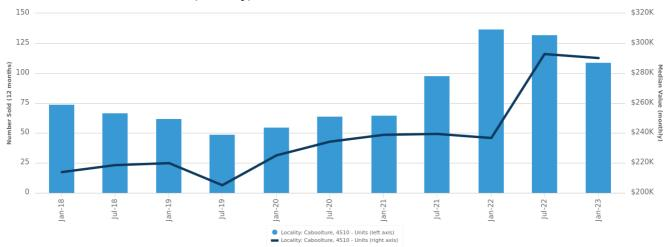
= number of houses currently On the Market or Sold within the last 6 months

*Agent advised

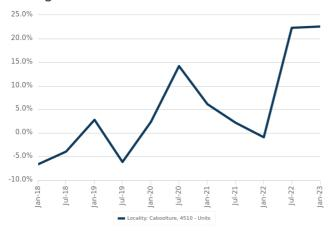


Units: For Sale

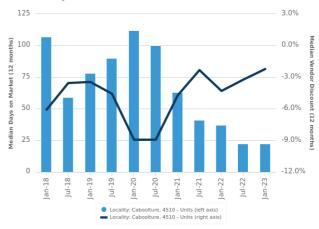
Number Sold vs. Median Value (monthly)

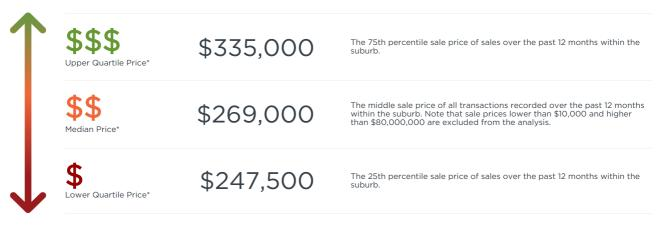


Change in Median Value



Median Days on Market vs. Median Vendor Discount





^{*}Statistics are calculated over a rolling 12 month period





Units: Market Activity Snapshot

On The Market

Recently Sold







There are no 1 bedroom Units on the market in this suburb



14/134-136 King Street Caboolture QLD 4510



Sold on 14 Apr 2023 \$100,000*





19/17 Newman Street Caboolture QLD 4510

Sold on 06 Feb 2023 \$115,000











6/6 Lee Street Caboolture QLD 4510

Listed on 13 Apr 2023 \$232,000







32/60-66 Elliott Street Caboolture QLD 4510

Sold on 21 Mar 2023 \$293,000*







5/19 Mary Street Caboolture QLD 4510

Listed on 13 Apr 2023 For Sale Now





348/26-32 Edward Street Caboolture QLD

Sold on 15 Mar 2023 \$300,000











6/19 Wallace Street Caboolture QLD 4510

Listed on 30 Mar 2023 FROM \$359,000



3/67 Lower King Street Caboolture QLD 4510

Sold on 17 Apr 2023









21 Charles Street Caboolture QLD 4510

Listed on 17 Mar 2023 \$399,000



2/67 Lower King Street Caboolture QLD 4510

Sold on 30 Mar 2023 \$352,000*





= number of units currently On the Market or Sold within the last 6 months

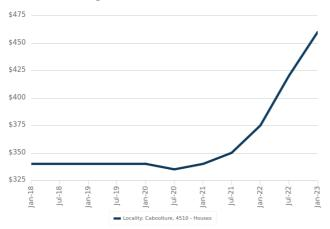
*Agent advised



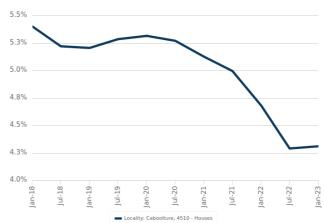


Houses: For Rent

Median Asking Rent (12 months)



Indicative Gross Rental Yield (12 months)





Houses: Rental Activity Snapshot

For Rent



14





1/73-75 Lower King Street Caboolture QLD

Listed on 24 Apr 2023 \$360/W







1/12 Manley Street Caboolture QLD 4510

Listed on 24 Apr 2023 \$350/W









40 Smiths Road Caboolture QLD 4510

Listed on 23 Apr 2023 \$480/W







2/9 Payne Street Caboolture QLD 4510













43 Cottonwood Street Caboolture QLD 4510

Listed on 20 Apr 2023 \$550/W



16 Herd Street Caboolture QLD 4510

Listed on 20 Apr 2023 \$600/W





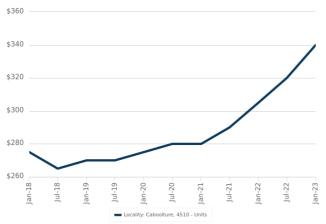
= number of houses observed as On the Market for Rent within the last month



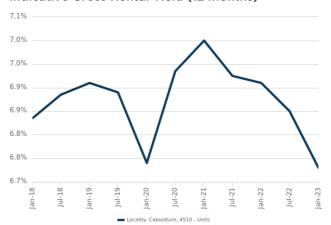


Units: For Rent





Indicative Gross Rental Yield (12 months)





Units: Rental Activity Snapshot

For Rent





There are no 1 bedroom Units for rent in this suburb









16/28-30 McKean Street Caboolture QLD 4510

Listed on 21 Apr 2023 \$350/W







7/91-93 Lower King Street Caboolture QLD











1/95 Summerfields Drive Caboolture QLD 4510

Listed on 05 Apr 2023 \$465/W





= number of units observed as On the Market for Rent within the last month



DISCLAIMER

Copyright

This publication reproduces materials and content owned or licenced by CoreLogic and may include data, statistics, estimates, indices, photographs, maps, tools, calculators (including their outputs), commentary, reports and other information (CoreLogic Data).

CoreLogic Standard Disclaimer

The CoreLogic Data provided in this publication is of a general nature and should not be construed as specific advice or relied upon in lieu of appropriate professional advice.

While CoreLogic uses commercially reasonable efforts to ensure the CoreLogic Data is current, CoreLogic does not warrant the accuracy, currency or completeness of the CoreLogic Data and to the full extent permitted by law excludes liability for any loss or damage howsoever arising (including through negligence) in connection with the CoreLogic Data.

This publication contains data and statistics provided by the Australian Bureau of Statistics, available at http://www.abs.gov.au/ and reproduced under Creative Commons Attribution 2.5 http://creativecommons.org/licenses/by/2.5/au/legalcode.

Mapping Data

A map showing an area or boundaries of a property is indicative only and may not be complete or accurate.

State and Territory Data

Based on or contains data provided by the State of Queensland (Department of Resources) 2023. In consideration of the State permitting use of this data you acknowledge and agree that the State gives no warranty in relation to the data (including accur acy, reliability, completeness, currency or suitability) and accepts no liability (including without limitation, liability in negligence) for any loss, damage or costs (including consequential damage) relating to any use of the data. Data must not be used for dir ect marketing or be used in breach of the privacy laws; more information at www.propertydatacodeofconduct.com.au

If you have any questions or concerns about the information in this report, please contact our customer care team.

Within Australia: 1300 734 318 Outside Australia: (+61) 7 3114 9999 Email us:customercare@corelogic.com.au